
Hands-On History Harvest

Rebecca S. Wingo September 2022



Hands-On History Harvest

History Harvest Case Study

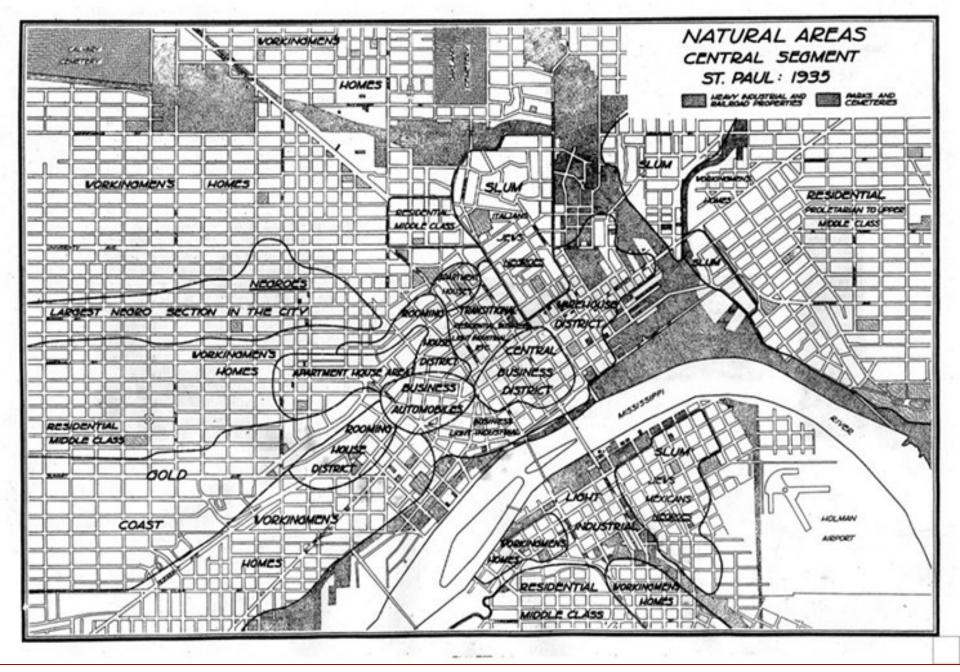
Tour Omeka-S Dashboard

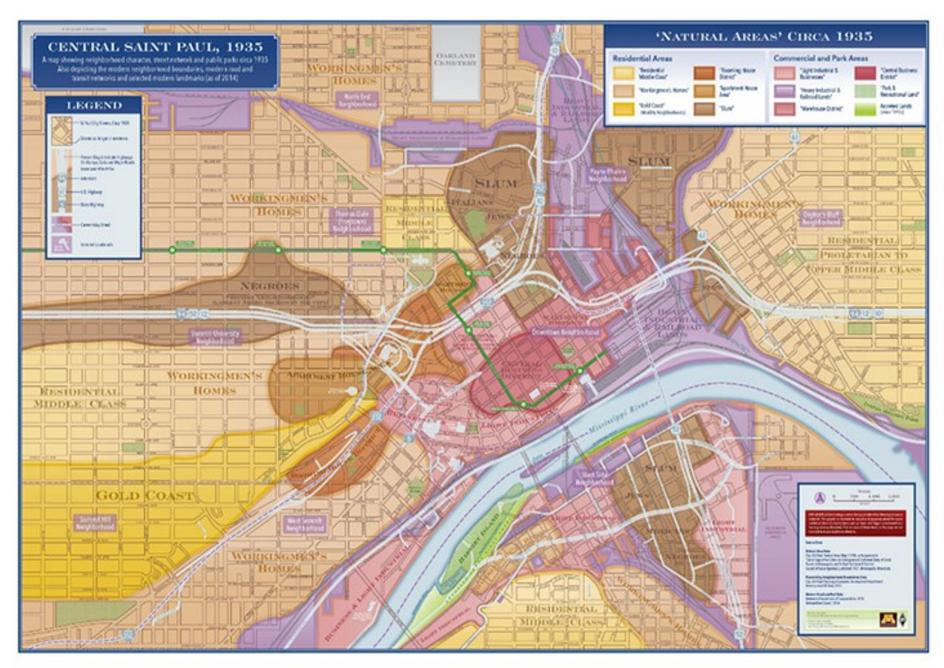
Submit to the Archive

Mock Interviews

Questions







Map courtesy of Streets.MN



What is a History Harvest?

- Community-based, student-driven project
- Uses digital technology to democratize history
- Makes invisible histories visible
- Innovative history pedagogy, lab model

Remembering Rondo



Photo Credit: Macalester Weekly

Classroom Collaboration

Hospitality Team

Registration Team

Artifact Team

Digitization Team

Oral History Team



Campus Collaboration

Civic Engagement Center | Paul Schadewald

Serie Center for Scholarship and Teaching

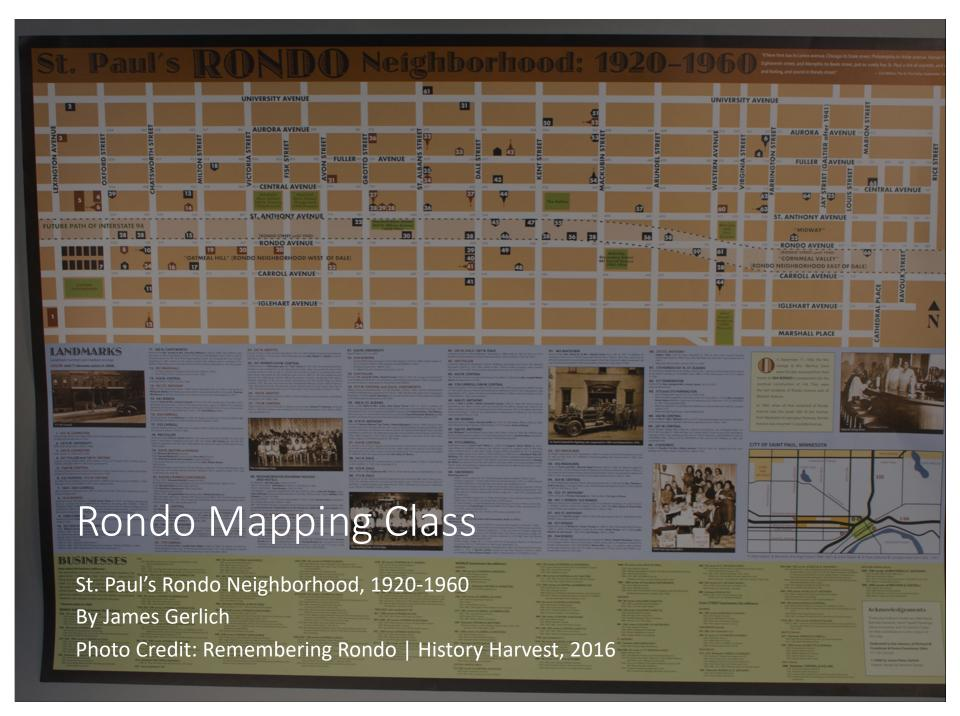
Department of History

DeWitt Wallace Library (Ellen Holt-Werle, Alexis Logsdon, John Meyerhofer)

Digital Resources Center (Alison Sommer)

Documentary Studies | Morgan Adamson

Department of Art & Photography | Eric Carroll

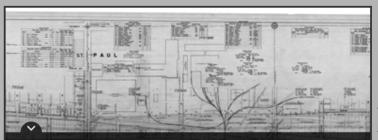


Historic Rondo Businesses

Rondo Avenue, Inc. 🔢 💆 🔗

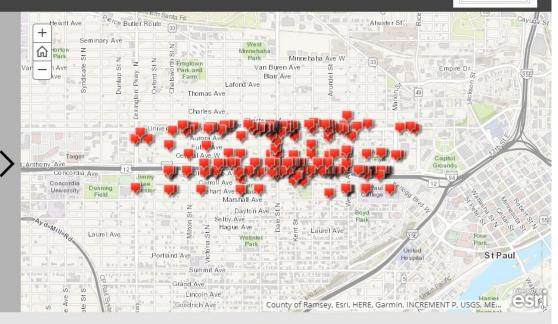
A Rondo Avenue, Inc. and Macalester College Partnership

RONDO AVENUE



Map of Historic Rondo Avenue Businesses

In the late 1950s, the Department of Transportation started construction on I-94 linking the downtowns of Minneapolis and St. Paul. Planners chose to run the highway through the business district of the Rondo neighborhood, home to the heart of the African American community in St. Paul. This map documents the vibrancy and self-sustainability of the community by mapping the businesses in the neighborhood from approximately 1920-1960. **LEARN MORE** about our process.





Map of Historic Rondo Avenue Businesses



391 Arundel St.



1048 Aurora Ave.



365 Aurora Ave.



440 Aurora Ave.



553 Aurora Ave.



236 Carroll Ave.



317 Carroll Ave.



320 Carroll Ave.



3

ReConnect Rondo Project



Image of highway construction in Rondo, 1960 Credit: ReconnectRondo.org



Artist rendition of smaller version of the Rondo land bridge
Credit: ReconnectRondo.org

Rondo Commemorative Plaza



Architectural Plans, Rondo Commemorative Plaza



Student Impact Jennifer Arnold

- Begins college as Computer Science Major
- Remembering Rondo History Harvest Course
 - → Presentation at Imagining America
 - → TA for History Harvest #2
- Declares History / CompSci double major
- Uses topic modeling (MALLET) in CompSci capstone
- Automation Engineer at Slack

Student Impact

Keaton Belbas

- Begins college as Computer Science
- StoryMapJS of slave narrative
- Remembering Rondo Mapping Course
 - → Presentation at Nebraska DH Forum
- Takes ArcGIS course with Geography
- Takes course mapping with R
- Geography Major, History & CompSci Minor



Hands-On History Harvest

History Harvest Case Study

Tour Omeka-S Dashboard

Submit to the Archive

Mock Interviews

Questions



https://rebeccawingo.com/historyharvest